
Banyule Significant Tree and Vegetation Assessments 2020





Banyule City Council is proud to acknowledge the Wurundjeri Woi-wurrung people as the traditional custodians of the land on which these significant trees are located. We pay our respect to all Aboriginal and Torres Strait Elders, past, present and emerging, who have resided in the area and have been an integral part of the region's history.

Contents

1.	Introduction	. 4
2.	Index of Trees	5
3.	Tree Assessments	. 9

1. Introduction

Trees play a major contribution to the diversity and health of Banyule's landscape and environment.

There are 95 trees, or tree groups, in this assessment that have been selected for their special significance. They include a variety of native and exotic trees and other vegetation, which are of landscape, habitat, horticultural or genetic value, are rare or of localised distribution, are outstanding examples of their species or are of cultural or historical significance. The trees have been independently assessed by a qualified arborist to determine their significance.

As these trees and areas of vegetation play a special role in our neighbourhoods, it is important they are protected and considered in future development proposals. Significant trees and areas of vegetation are protected in the Banyule Planning Scheme by an Environmental Significance Overlay (ESO4). This assessment provides the basis for the recommended inclusion of an additional 95 trees or tree groups to the ESO4.

Each assessment includes:

- a code, which is the specific number for a given tree as identified in this assessment and in the FSO4
- details of each tree or tree group
- why the tree is significant

Table 1 outlines all the reasons for significance applied in these assessments. Table 2 lists the species and addresses of the 95 trees or tree groups.

Table 1: Criteria to identify significance

Reason for Significance	Criteria
Landscape	A tree or group of trees with outstanding aesthetic value or which frame or screen views, or act as a landmark.
Size	Any tree of outstanding size in height, girth or canopy spread.
Age	Any tree of an age that makes it old or venerable for its species variant.
Botanical	A tree which is rarely found in the wild or in cultivation.
Horticultural	Any tree which is of outstanding horticultural or genetic value, and which could be an important stock for future propagation.
Historic	Any tree with a specific historic or commemorative association.
Form	Any tree with an outstanding, unusual, abnormal or curious growth form.
Remnant	Trees which survive from the pre-European era.
Habitat	A tree or group of trees with outstanding value as habitat or niche for native flora and fauna.
Aboriginal	A tree which has associations with aboriginal culture or heritage.

Significance criteria based on the *City of Banyule, Significant Tree and Vegetation Study,* Centre for Urban Horticulture, University of Melbourne, March 2000

2. Index of Trees

Table 2: List of Trees Included in this Assessment

Code	Species of vegetation	Address of vegetation
421	Yellow Box Eucalyptus melliodora	40 Warwick Road, Greensborough
423	Golden Elm Ulmus glabra 'Lutescens'	2 Somerset Drive, Viewbank
424	Bhutan Cypress Cupressus torulosa	87 The Boulevard, Ivanhoe
425	Yellow Gum Eucalyptus leucoxylon ssp. connata	1 Baranbali Grove, Greensborough
428	Bunya-Bunya Pine Araucaria bidwillii	3 Glen Drive, Eaglemont
429	Yellow Box Eucalyptus melliodora	15 Tarwarri Court, Greensborough
430	Algerian Oak Quercus canariensis	76 St Elmo Road, Ivanhoe
431	River Red Gum Eucalyptus camaldulensis	3 Radio Drive, Viewbank
432	Pencil Pine, Italian Pine Cupressus sempervirens (2)	195 The Boulevard, Ivanhoe East
433	Chinese Weeping Cypress Cupressus funebris	3 Glen Drive, Eaglemont
434	Giant Redwood Sequoiadendron giganteum	16 Edgar Street, Heidelberg
439	Yellow Gum Eucalyptus leucoxylon ssp. connata	5 Hope Street, Greensborough
440	Yellow Gum Eucalyptus leucoxylon ssp. connata	Albion Crescent road reserve, Greensborough
441	Yellow Gum Eucalyptus leucoxylon ssp. connata	21 Willis Street, Greensborough
442	Yellow Gum Eucalyptus leucoxylon ssp. connata	6 Carnon Street, Greensborough
443	Yellow Gum Eucalyptus leucoxylon ssp. connata	Carnon Street road reserve, Greensborough
444	Yellow Gum Eucalyptus leucoxylon ssp. connata	6 Carnon Street, Greensborough
445	River Red Gum Eucalyptus camaldulensis	13 Gruyere Crescent, Ivanhoe East
446	Persian Oak Quercus macranthera	53 Banksia Street, Eaglemont
449	Golden Elm Ulmus glabra 'Lutescens'	206 Lower Plenty Road, Rosanna
450	Flat-topped Yate Eucalyptus occidentalis	302 Upper Heidelberg Road, Ivanhoe
451	Burr Oak Quercus macrocarpa	1 The Boulevard, Ivanhoe
452	Atlas Cedar Cedrus atlantica	30 Lower Heidelberg Road, Ivanhoe

Code	Species of vegetation	Address of vegetation
453	River Red Gum Eucalyptus camaldulensis	Seymour Road road reserve, Viewbank
454	River Red Gum Eucalyptus camaldulensis	2 Radio Drive, Viewbank
455	River Red Gum Eucalyptus camaldulensis	2 Radio Drive, Viewbank
456	Bhutan Cypress Cupressus torulosa (2)	195 The Boulevard, Ivanhoe East
457	Maritime Pine Pinus pinaster	3 Glen Drive, Eaglemont
458	Spotted Gum Corymbia maculata	3 Studley Road, Ivanhoe
459	Common Fig Ficus carica	2 Moola Close, Yallambie
460	Smooth Arizona Cypress Hesperocyparis arizonica var. glabra 'Hodginsii'	32 Invermay Grove, Rosanna
461	Dutch Elm Ulmus x hollandica	114 Brown Street, Heidelberg
462	Golden Elm Ulmus glabra 'Lutescens'	174 Mountain View Road, Briar Hill
463	Bottle Tree Brachychiton Rupestris	1/7 William Street, Greensborough
464	River Red Gum Eucalyptus camaldulensis	32 Glenard Drive, Eaglemont
465	Yellow Box Eucalyptus melliodora	131-135 Grimshaw Street, Greensborough
467	Southern Mahogany Eucalyptus botryoides	10 Silverdale Road, Eaglemont
667	Sesile Oak Quercus petraea (3)	2 Beverley Road, Heidelberg
671	English Elm Ulmus procera	268 Grimshaw Street, Watsonia North
685	Narrow-leaved black peppermint Eucalyptus nicholii	Nepean Street road reserve, Watsonia
687	Tuart Eucalyptus gomphocephala	212 Waterdale Road, Ivanhoe
689	Long-Leafed Box Eucalyptus goniocalyx	212 Waterdale Road, Ivanhoe
690	Canary Island Date Palm Phoenix canariensis	128 Ford Street, Ivanhoe
691	Weeping Elm Ulmus glabra 'Camperdownii'	589 Upper Heidelberg Road, Heidelberg Heights
693	Red Box Eucalyptus polyanthemos	6 St Faiths Road, Montmorency
694	Hickory Wattle, Lightwood Acacia implexa	590 Upper Heidelberg Road, Heidelberg
696	Common or English Oak Quercus robur	97 Hawdon Street, Heidelberg

Code	Species of vegetation	Address of vegetation
697	Common or English Oak Quercus robur	137 Hawdon Street, Heidelberg
698	Coral Tree Erythrina lysistemon	201 Waterdale Road, Ivanhoe
699	Dutch Elm Ulmus x hollandica (2)	1 Beverley Road, Heidelberg
700	Kurrajong Brachychiton populneus	23 Philip Street, Lower Plenty
701	Yellow Gum Eucalyptus leucoxylon	23 Wattle Avenue, Montmorency
702	Weeping Elm Ulmus glabra 'Camperdownii'	354 Upper Heidelberg Road, Ivanhoe
703	Yellow Box Eucalyptus melliodora	229 Rosanna Road, Rosanna
708	Brittle Gum Eucalyptus mannifera	11 Rill Street, Heidelberg
710	Long-Leafed Box Eucalyptus goniocalyx	63 Buena Vista Drive, Montmorency
711	Flame Tree Brachychiton acerifolius	28 Louise Street, Heidelberg
713	Yellow Box Eucalyptus melliodora	1A Woodland Grove, Montmorency
714	River Red Gum Eucalyptus camaldulensis	45 Cleveland Avenue, Lower Plenty
715	River Red Gum Eucalyptus camaldulensis	45 Cleveland Avenue, Lower Plenty
721	Bunya-Bunya Pine Araucaria bidwillii	16 Brooke Street, Eaglemont
727	Bhutan Cypress Cupressus torulosa (13)	41 The Ridgeway, Ivanhoe
731	Common or English Oak Quercus robur	10 Salisbury Avenue, Ivanhoe
753	Yellow Gum Eucalyptus leucoxylon ssp. connata	4 Greenhill Road, Greensborough
754	Cork Oak Quercus suber	1/12 Finlayson Street, Rosanna
755	Yellow Box Eucalyptus melliodora	31 Byron Avenue, Lower Plenty
766	Yellow Box Eucalyptus melliodora (7)	Rattray Road road reserve & Right of Way RW355, Montmorency
770	Candle Bark Gum Eucalyptus rubida (8)	25 Belmont Crescent, Montmorency
771	Yellow Box Eucalyptus melliodora	25 Belmont Crescent, Montmorency
773	Yellow Box Eucalyptus melliodora	36 Were Street, Montmorency
775	Long-Leafed Box Eucalyptus goniocalyx	Were Street road reserve, Montmorency
776	Yellow Box Eucalyptus melliodora	2B Wellington Street, Montmorency

Code	Species of vegetation	Address of vegetation
778	Manna Gum, White Gum, Ribbon Gum Eucalyptus viminalis	Kenilworth Parade road reserve, Ivanhoe
782	River Red Gum Eucalyptus camaldulensis	Rattray Road road reserve, Montmorency
784	Yellow Box Eucalyptus melliodora	McFarlane Street road reserve, Montmorency
786	Yellow Box Eucalyptus melliodora	13 Wilson Avenue, Montmorency
788	Long-Leafed Box Eucalyptus goniocalyx (6) Yellow Box Eucalyptus melliodora (8) Candle Bark Gum Eucalyptus rubida (2)	Sackville Street road reserve, Montmorency
789	Red Iron Bark Eucalyptus sideroxylon	Were Street road reserve, Montmorency
799	Bhutan Cypress Cupressus torulosa	5 Brooke Street, Eaglemont
800	River Red Gum Eucalyptus camaldulensis	153 Lower Plenty Road, Rosanna
803	Red Iron Bark Eucalyptus sideroxylon	Were Street road reserve, Montmorency
807	Lemon Scented Gum Corymbia citriodora (2)	11-15 Lochabar Court, Ivanhoe
812	Studley Park Gum Eucalyptus x studleyensis	208 Mountain View Road, Briar Hill
830	Tuart Eucalyptus gomphocephala	11-15 Lochabar Court, Ivanhoe
832	River Red Gum Eucalyptus camaldulensis	290-332 Banyule Road, Viewbank
841	River Red Gum Eucalyptus camaldulensis	Rattray Road road reserve, Montmorency
842	Yellow Box Eucalyptus melliodora	7 Wellington Street, Montmorency
843	Peppercorn Schinus molle	11-15 Lochabar Court, Ivanhoe
844	Lemon Scented Gum Corymbia citriodora	22 Lower Heidelberg Road, Ivanhoe
847	English Oak Quercus robur	2 Beverley Road, Heidelberg
854	River Red Gum Eucalyptus camaldulensis	Rattray Road road reserve, Montmorency
855	Scarlet Oak Quercus coccinea	83 Locksley Road, Ivanhoe
859	River Red Gum Eucalyptus camaldulensis	136 Banyule Road, Viewbank
860	Studley Park Gum Eucalyptus x studleyensis	136 Banyule Road, Viewbank
861	River Red Gum Eucalyptus camaldulensis (5)	136 Banyule Road, Viewbank

3.	_	A	
2	Iroo	Assessme	ntc
	1166	HOVEVOILE	1115

No

Banyule Code 421

Botanical Name Eucalyptus melliodora

Common Name Yellow Box

Location 40 Warwick Road
Suburb GREENSBOROUGH

S				

Significance Level Local

Landscape No Historic No

Size Yes Form No

Age Yes Remnant No

Botanical No Habitat No

Horticulture No Aboriginal

Significance Statement

This tree is significant for its outstanding size and age. It is significant at the Local Level.

Details

No Of Trees 1

Estimated Age 100

Height(M) 25

Spread(M) 18

Circumference(M) 2.83

Overall Condition Fair

Health Good

Form Good

Structure Fair



No

Banyule Code 423

Botanical Name Ulmus glabra 'Lutescens'

Common Name Golden Elm

Location 2 Somerset Drive

Suburb VIEWBANK

	ıifi		

Significance Level Local

Landscape Yes Historic No

Size Yes Form No

Age No Remnant No

Botanical No Habitat No

Horticulture No Aboriginal

Significance Statement

This tree is significant for its size and for its aesthetic contribution to the immediate and local landscape. It is significant at the Local Level.

Details

No Of Trees 1
Estimated Age 70

Height(M) 15

Spread(M) 17

Circumference(M) 2.76

Overall Condition Good

Health Good

Form Good

Structure Fair



No

Banyule Code 424

Botanical Name Cupressus torulosa

Common Name Bhutan Cypress
Location 87 The Boulevard

Suburb IVANHOE

	OF TA	1110	A 14	an
171	YIII	<i>H I I</i> (G)		UР
\sim	gni	,,,,		

Significance Level Local

Landscape Yes Historic No

Size Yes Form No

Age No Remnant No

Botanical No Habitat No

Horticulture No Aboriginal

Significance Statement

This tree is significant for its outstanding size, and for its aesthetic contribution to the immediate and local landscape. It is significant at the Local Level.

Details

No Of Trees

Estimated Age 65

Height(M) 17

Spread(M) 9

Circumference(M) 1.72

Overall Condition Good

Health Good

Form Fair

Structure Good



No

Banyule Code 425

Botanical Name Eucalyptus leucoxylon subsp. connata

Common Name Yellow Gum

Location 1 Baranbali Grove
Suburb GREENSBOROUGH

Signific	an	ce
----------	----	----

Significance Level Local

Landscape Yes Historic No

Size Yes Form No

Age Yes Remnant Yes

Botanical No Habitat Yes

Horticulture No Aboriginal

Significance Statement

This remnant tree is significant for its outstanding size, age, and habitat value, and for its aesthetic contribution to the immediate and local landscape. It is significant at the Local Level.

Details

No Of Trees

Estimated Age 130

Height(M) 21

Spread(M) 20

Circumference(M) 3.45

Overall Condition Good

Health Good

Form Fair

Structure Good



No

No

Banyule Code 428

Botanical Name Araucaria bidwillii

Common Name Bunya-Bunya Pine

Location 3 Glen Drive
Suburb EAGLEMONT

Signific	an	ce
----------	----	----

Significance Level Local

Landscape Yes Historic Yes

Size Yes Form No

Age No Remnant

No

Botanical No Habitat No

Aboriginal

Details

Horticulture

No Of Trees 1

Estimated Age 162

Height(M) 24

Spread(M) 15

Circumference(M) 3.11

Overall Condition Good

Health Good

Form Good

Structure Fair

Public Ownership No

Significance Statement

This tree is significant for its size, for its historic value, and for its aesthetic contribution to the immediate and local landscape. It is significant at the Local Level.



No

Banyule Code 429

Botanical Name Eucalyptus melliodora

Common Name Yellow Box

Location 15 Tarwarri Court
Suburb GREENSBOROUGH

	m	711	10	пn	co
9	8	uj	ic	an	ıı

Significance Level Local

Landscape Yes Historic No

Size Yes Form No

Age Yes Remnant Yes

Botanical No Habitat No

Horticulture No Aboriginal

Significance Statement

This remnant tree is significant for its outstanding size and age, and for its aesthetic contribution to the immediate and local landscape. It is significant at the Local Level.

Details

No Of Trees

Estimated Age 130

Height(M) 25

Spread(M) 20

Circumference(M) 2.51

Overall Condition Good

Health Good

Form Good

Structure Good



No

No

Banyule Code 430

Botanical Name Quercus canariensis

Common Name Algerian Oak

Location 76 St Elmo Road

Suburb IVANHOE

S				

Significance Level Local

Landscape Yes Historic No

Size No Form No

Age No Remnant

Botanical No Habitat No

Horticulture No Aboriginal

Significance Statement

This tree is significant for its aesthetic contribution to the immediate and local landscape. It is significant at the Local

Level.

Details

No Of Trees 1

Estimated Age 90

Height(M) 15

Spread(M) 19


Circumference(M) 5.97

Overall Condition Good

Health Good

Form Good

Structure Good



No

No

Banyule Code 431

Eucalyptus camaldulensis Botanical Name

Common Name **River Red Gum** 3 Radio Drive Location Suburb **VIEWBANK**

		an	

Significance Level Local

No Landscape No Historic

Yes Size Form No

No Remnant Age

Botanical No Yes Habitat

Horticulture No Aboriginal

Significance Statement

This tree is significant for its outstanding size and for its outstanding habitat value. It is significant at the Local Level.

Details

Structure

No Of Trees

Estimated Age 90

15 Height(M)

15 Spread(M)

3.42 Circumference(M)

Good - Fair **Overall Condition**

Health Good **Form** Fair **Poor**

No Public Ownership



No

No

Banyule Code 432

Botanical Name Cupressus sempervirens

Common Name Pencil Pine, Italian Pine

Location 195 The Boulevard

Suburb IVANHOE EAST

gn		

Significance Level Local

Landscape Yes Historic No

Size No Form No

Age No Remnant

Botanical No Habitat No

Horticulture No Aboriginal

Significance Statement

This pair of trees are significant for their aesthetic contribution to the immediate and local landscape. They are significant

at the Local Level.

Details

No Of Trees 2

Estimated Age 90

Height(M) 16

Spread(M) 4 - 6

Circumference(M) 1.72

Overall Condition Good

Health Good

Form Good

Structure Good



No

Banyule Code 433

Botanical Name Cupressus funebris

Common Name Chinese Weeping Cypress

Location 3 Glen Drive
Suburb EAGLEMONT

ign		

Significance Level Local

Landscape No Historic Yes

Size No Form No

Age Yes Remnant No

Botanical No Habitat No

Horticulture No Aboriginal

Significance Statement

Planted in the 1860's and retained in the creation of the Mount Eagle Estate, this tree is significant for its age and historic associations. It is significant at the Local Level.

Details

No Of Trees 1

Estimated Age 162

Height(M) 22

Spread(M) 6

Circumference(M) 2.32

Overall Condition Good - Fair

Health Good

Form Fair Structure Fair



No

No

No

No

No

Banyule Code 434

Botanical Name Sequoiadendron giganteum

Common Name Giant Redwood

Location 16 Edgar Rd

Suburb HEIDELBERG

Significance Level	Local	
Landscape	Yes	Historic
Size	No	Form
Age	No	Remnant

Habitat

Aboriginal

Yes

No

Significance Statement

This tree is significant for its botanical value as species rarely cultivated in Banyule's residential gardens, and for its aesthetic contribution to the immediate and local landscape. It is significant at the Local Level.

Details

Botanical

Horticulture

Significance

No Of Trees 100 Estimated Age 14 Height(M) 12 Spread(M) 4.1 Circumference(M) Good **Overall Condition** Good Health **Form** Fair Good Structure No Public Ownership



No

Banyule Code 439

Botanical Name Eucalyptus leucoxylon subsp. connata

Common Name Yellow Gum
Location 5 Hope St

Suburb GREENSBOROUGH

	CT 14	**	10	O 1/4	00
171	gn	LII	u or		UP
~•,	~~	٠,,	•		

Significance Level Local

Landscape Yes Historic No

Size Yes Form No

Age No Remnant No

Botanical No Habitat Yes

Horticulture No Aboriginal

Significance Statement

This tree is significant for its outstanding size and habitat contribution, and for its aesthetic contribution to the immediate and local landscape. It is significant at

the Local Level.

Details

No Of Trees

Estimated Age 120

Height(M) 22

Spread(M) 20

Circumference(M) 4.3

Overall Condition Good

Health Good

Form Good

Structure Good



No

Yes

No

Banyule Code 440

Botanical Name Eucalyptus leucoxylon subsp. connata

Common Name Yellow Gum

Albion Crescent Road Reserve Location

Suburb **GREENSBOROUGH**

gn		

Local Significance Level

Yes Landscape No Historic

Yes Size Form No

No Remnant Age

Botanical No Habitat

Horticulture No Aboriginal

Significance Statement

This tree is significant for its size, its provision of habitat for native fauna species (including endangered swift parrots), and for its aesthetic contribution to the immediate and local landscape. It

is significant at the Local Level.

Details

No Of Trees

Estimated Age 100

22 Height

15 Spread

3.04 Circumference

Fair **Overall Condition**

Good Health

Form Fair

Fair Structure

Yes Public Ownership



No

No

Banyule Code 441

Botanical Name Eucalyptus leucoxylon subsp. connata

Common Name Yellow Gum

Location 21 Willis Street

Suburb GREENSBOROUGH

	ıifi		

Significance Level Local

Landscape Yes Historic No

Size Yes Form No

Age No Remnant

Botanical No Habitat No

Horticulture No Aboriginal

Significance Statement

This tree is significant for its outstanding size and for its aesthetic contribution to the immediate and local landscape. It is significant at the Local Level.

Details

No Of Trees

Estimated Age 100

Height(M) 17

Spread(M) 18

Circumference(M) 2.07

Overall Condition Good

Health Good

Form Good

Structure Good



No

No

Banyule Code 442

Botanical Name Eucalyptus leucoxylon subsp. connata

Common Name Yellow Gum
Location 6 Carnon St

Suburb GREENSBOROUGH

	ıifi		

Significance Level Local

Landscape Yes Historic No

Size No Form No

Age Yes Remnant

Botanical No Habitat No

Horticulture No Aboriginal

Significance Statement

This large tree is significant for its age and for its aesthetic contribution to the immediate and local landscape. It is significant at the Local Level.

Details

No Of Trees 1

Estimated Age 110

Height(M) 17

Spread(M) 18

Circumference(M) 2.85

Overall Condition Good

Health Good

Form Good

Structure Good



No

Banyule Code 443

Botanical Name Eucalyptus leucoxylon subsp. connata

Common Name Yellow Gum

Location Carnon Street Road Reserve

Suburb GREENSBOROUGH

	ıifi		

Significance Level Local

Landscape Yes Historic No

Size No Form No

Age Yes Remnant No

Botanical No Habitat Yes

Horticulture No Aboriginal

Significance Statement

This tree is significant for its age, its provision of habitat for native fauna species (including endangered swift parrots), and for its aesthetic contribution to the immediate and local landscape. It

is significant at the Local Level.

Details

No Of Trees 1

Estimated Age 90

Height(M) 17

Spread(M) 17

Circumference(M) 2.48

Overall Condition Good

Health Good

Form Good

Structure Fair

Public Ownership Yes



No

Yes

No

Banyule Code 444

Botanical Name Eucalyptus leucoxylon subsp. connata

Common Name Yellow Gum
Location 6 Carnon St

Suburb GREENSBOROUGH

Si				

Significance Level Local

Landscape No Historic

Size No Form No

Age Yes Remnant No

Botanical No Habitat

Horticulture No Aboriginal

Significance Statement

This tree is significant for its age, and for its provision of habitat for native fauna species (including endangered swift parrots). It is significant at the Local

Level.

Details

No Of Trees 1

Estimated Age 120

Height(M) 18

Spread(M) 16

Circumference(M) 2.63

Overall Condition Fair

Health Good

Form Fair

Structure Poor



No

Banyule Code 445

Botanical Name Eucalyptus camaldulensis

Common Name River Red Gum

Location 13 Gruyere St

Suburb IVANHOE EAST

	S	įį	gn	ij	i	C	aı	ı	C	e
--	---	----	----	----	---	---	----	---	---	---

Significance Level Local

Landscape Yes Historic No

Size Yes Form No

Age No Remnant No

Botanical No Habitat No

Horticulture No Aboriginal

Significance Statement

This tree is significant for its outstanding size, and for its aesthetic contribution to the immediate and local landscape. It is significant at the Local Level.

Details

No Of Trees 1

Estimated Age 150

Height(M) 20

Spread(M) 25

Circumference(M) 5.74

Overall Condition Good

Health Good

Form Good

Structure Fair



No

Banyule Code 446

Botanical Name Quercus macranthera

Common Name Persian Oak

Location 53 Banksia St

Suburb EAGLEMONT

Significance

Significance Level Local

Landscape Yes Historic No

Size Yes Form No

Age Yes Remnant No

Botanical No Habitat No

Horticulture No Aboriginal

Significance Statement

This tree is significant for its outstanding size and age, and for its aesthetic contribution to the immediate and local landscape. It is significant at the Local Level.

Details

No Of Trees 1

Estimated Age 100

Height(M) 17

Spread(M) 17

Circumference(M) 3.58

Overall Condition Good

Health Good

Form Good

Structure Good



Banyule Code 449

Botanical Name Ulmus glabra 'Lutescens'

Common Name Golden Elm

Location 206 Lower Plenty Rd

Suburb ROSANNA

S					

Significance Level Local

_----

Landscape Yes

Historic

No

Yes

Form

Yes

No

No

No

Remnant

No

No

Habitat

No

Aboriginal

Significance Statement

This tree is significant for its size and form, and for its aesthetic contribution to the immediate and local landscape. It is significant at the Local Level.

Details

Botanical

Horticulture

Size

Age

No Of Trees

•

Estimated Age

60

Height(M)

14

Spread(M)

18 2.35

Circumference(M)

Overall Condition

Very Good

Health

Good

Form

Excellent

Structure

Good

No



Banyule Code 450

Botanical Name Eucalyptus occidentalis

Common Name Flat-topped Yate

Location 302 Upper Heidelberg Rd

Suburb IVANHOE

Significance
Significance Level

Local

Yes

No

Yes

Landscape Yes

Historic

No

Size

Form

No No

No

No

Age No

Remnant

Habitat

Aboriginal

Significance Statement

This tree is significant for its size, its horticultural value as species rarely cultivated in Banyule's residential gardens, and for its aesthetic contribution to the immediate and local landscape. It

is significant at the Local Level.

Details

Botanical

Horticulture

No Of Trees

Estimated Age 50

Height(M) 21

Spread(M) 15

Circumference(M) 2.04

Overall Condition Good

Health Good

Form Fair

Structure Good



Banyule Code 451

Botanical Name Quercus macrocarpa

Common Name Burr Oak

Location 1 The Boulevard

Suburb IVANHOE

Significance			
Significance Level	Local		
Landscape	Yes	Historic	No
Size	Yes	Form	No
Age	No	Remnant	No
Botanical	Yes	Habitat	No
Horticulture	No	Aboriginal	No

Significance Statement

This tree is significant for its size, its botanical value as species rarely cultivated in Banyule's residential gardens, and for its aesthetic contribution to the immediate and local landscape. It is significant at the Local Level.

Details

No Of Trees Estimated Age 75 17 Height(M) 23 Spread(M) 2.82 Circumference(M) Good **Overall Condition** Health Good Form Fair Good Structure No Public Ownership



No

No

Banyule Code 452

Botanical Name Cedrus atlantica

Common Name Atlas Cedar

Location 30 Lower Heidelberg Rd

Suburb IVANHOE EAST

Signi	ficance

Significance Level Local

Landscape Yes Historic No

Size Yes Form No

Age No Remnant

Botanical No Habitat No

Horticulture No Aboriginal

Significance Statement

This tree is significant for its outstanding size and for its aesthetic contribution to the immediate and local landscape. It is significant at the Local Level.

Details

No Of Trees 1

Estimated Age 85

Height(M) 20

Spread(M) 24

Circumference(M) 3.76

Overall Condition Good

Health Good

Form Good

Structure Good



No

No

Banyule Code 453

Botanical Name Eucalyptus camaldulensis

Common Name River Red Gum

Location Seymour Road, Road Reserve

Suburb VIEWBANK

S					

Significance Level Local

Landscape No Historic No

Size No Form No

Age No Remnant

Botanical No Habitat Yes

Horticulture No Aboriginal

Significance Statement

This tree is significant for its outstanding habitat value. It is significant at the Local Level.

Details

No Of Trees 1

Estimated Age 90

Height(M) 15

Spread(M) 14

Circumference(M) 3.11

Overall Condition Fair

Health Good

Form Fair

Structure Poor

Public Ownership Yes



No

No

Yes

Yes

No

Historic

Form

Remnant

Habitat

Aboriginal

Banyule Code 454

Botanical Name Eucalyptus camaldulensis

Common Name **River Red Gum** 2 Radio Drive Location Suburb **VIEWBANK**

Sig	nifica	nce
<u> </u>		

Local Significance Level

Yes Landscape

Yes Size

Yes Age

Botanical No

Horticulture No

Significance Statement

This remnant tree is significant for its outstanding size and habitat value, and for its aesthetic contribution to the immediate and local landscape. It is

significant at the Local Level.

Details

No Of Trees

Estimated Age 150

25 Height(M)

21 Spread(M)

4.36 Circumference(M)

Fair **Overall Condition**

Health Fair

Form Fair

Poor Structure

No Public Ownership



No

Banyule Code 455

Botanical Name Eucalyptus camaldulensis

Common NameRiver Red GumLocation2 Radio DriveSuburbVIEWBANK

	OF TA	1110	A 14	an
171	YIII	<i>H I I</i> (G)		UР
\sim	gni	,,,,		

Significance Level Local

Landscape Yes Historic No

Size Yes Form No

Age Yes Remnant Yes

Botanical No Habitat Yes

Horticulture No Aboriginal

Significance Statement

This remnant tree is significant for its outstanding size, age, and habitat value, and for its aesthetic contribution to the immediate and local landscape. It is significant at the Local Level.

Details

No Of Trees

Estimated Age 200

Height(M) 18

Spread(M) 16

Circumference(M) 4.02

Overall Condition Fair

Health Good

Form Fair

Structure Poor



No

Banyule Code 456

Botanical Name Cupressus torulosa

Common Name Bhutan Cypress

Location 195 The Boulevard

Suburb IVANHOE EAST

	OF TA	1110	A 14	an
171	YIII	<i>H I I</i> (G)		UР
\sim	gni	,,,,		

Significance Level Local

Landscape Yes Historic No

Size No Form No

Age No Remnant No

Botanical No Habitat No

Horticulture No Aboriginal

Significance Statement

This pair of trees are significant for their aesthetic contribution to the immediate and local landscape. They are significant

at the Local Level.

Details

No Of Trees 2

Estimated Age 90

Height(M) 16

Spread(M) 4 - 6

Circumference(M) 1.72

Overall Condition Good

Health Good

Form Good

Structure Good



No

No

Banyule Code 457

Botanical Name Pinus pinaster

Common Name Maritime Pine

Location 3 Glen Drive

Suburb EAGLEMONT

	OF TA	1110	A 14	an
171	YIII	<i>H I I</i> (G)		UР
\sim	gni	,,,,		

Significance Level Local

Landscape No Historic Yes

Size No Form No

Age Yes Remnant

No

Botanical No Habitat No

Aboriginal

Significance Statement

Planted in the 1860's and retained in the creation of the Mount Eagle Estate, this tree is significant for its age and historic associations. It is significant at the Local

Level.

Details

Horticulture

No Of Trees 1

Estimated Age 162

Height(M) 20

Spread(M) 17


Circumference(M) 2.41

Overall Condition Fair

Health Good

Form Poor

Structure Fair



Banyule Code 458

Botanical Name Corymbia maculata

Common Name Spotted Gum

Location 3 Studley Rd - Ivanhoe RSL

No

Suburb IVANHOE

Significance				
Significance Level	Local			Significance Statement
Landscape	Yes	Historic	No	This tree is significant for its outstanding
Size	Yes	Form	No	size and for its aesthetic contribution to
Age	No	Remnant	No	the immediate and local landscape. It is
Botanical	No	Habitat	No	significant at the Local Level.

Aboriginal

No

Details

Horticulture

No Of Trees Estimated Age 70 20 Height(M) Spread(M) 16 2.51 Circumference(M) Good **Overall Condition** Good Health Form Good Good Structure No Public Ownership



Yes

No

No

Banyule Code 459

Botanical Name Ficus carica Common Name **Common Fig** 2 Moola Close Location Suburb **YALLAMBIE**

gn		

Local Significance Level

No Landscape Historic

No Size Form No

Yes Remnant Age

Botanical No No Habitat

Horticulture No Aboriginal

Significance Statement

This tree is significant as a remnant planting from the former Yallambie Homestead orchard. It is significant for its age, and for its horticultural and historic associations. It is significant at the Local

Level.

Details

No Of Trees 120 Estimated Age

2.5 Height(M)

Spread(M)

Multitrunked Circumference(M)

Fair **Overall Condition** Health Good **Form** Poor Fair Structure Yes Public Ownership



No

No

Banyule Code 460

Botanical Name Hesperocyparis arizonica var. glabra 'Hodginsii'

Common Name **Smooth Arizona Cypress**

32 Invermay Grove Location

Suburb **ROSANNA**

	n			

Local Significance Level

Yes Landscape No Historic

No Size Form No

No Remnant Age

Botanical No No Habitat

Horticulture Yes Aboriginal

Significance Statement

This tree is significant for its horticultural value as species rarely cultivated in Banyule's residential gardens, and for its aesthetic contribution to the immediate and local landscape. It is significant at

the Local Level.

Details

Structure

No Of Trees

Estimated Age 80

16 Height(M)

Spread(M)

2.63 Circumference(M)

Very Good Overall Condition

Excellent Health

Form Good Fair

No Public Ownership



No

No

Banyule Code 461

Botanical Name Ulmus x hollandica

Common Name Dutch Elm

Location 114 Brown St
Suburb HEIDELBERG

	OF TA	1110	A 14	an
171	YIII	<i>H I I</i> (G)		UР
\sim	gni	,,,,		

Significance Level Local

Landscape Yes Historic No

Size No Form No

Age No Remnant

Botanical No Habitat No

Horticulture No Aboriginal

Significance Statement

This tree is significant for its outstanding aesthetic contribution to the immediate and local landscape. It is significant at the Local Level.

Details

No Of Trees 1

Estimated Age 170

Height(M) 15

Spread(M) 20

Circumference(M) 2.95

Overall Condition Very Good

Health Excellent

Form Excellent

Structure Good



No

Banyule Code 462

Botanical Name Ulmus glabra 'Lutescens'

Common Name Golden Elm

Location 174 Mountain View Road

No

Suburb BRIAR HILL

Significance Significance Level	Local		
Landscape	Yes	Historic	No
Size	No	Form	No
Age	No	Remnant	No
Botanical	No	Habitat	No

Aboriginal

Significance Statement

This tree is significant for its aesthetic contribution to the immediate and local landscape. It is significant at the Local Level.

Details

Horticulture

No Of Trees 65 Estimated Age 14 Height(M) 18 Spread(M) 2.04 Circumference(M) **Overall Condition** Good Health Good **Form** Fair Structure Good Public Ownership No



Banyule Code 463

Botanical Name Brachychiton Rupestris

Common Name Bottle Tree

Location 1/7 William Street
Suburb GREENSBOROUGH

Significance Significance Level	Local		
Landscape	Yes	Historic	No
Size	No	Form	No
Age	No	Remnant	No
Botanical	Yes	Habitat	No
Horticulture	No	Aboriginal	No

Significance Statement

This tree is significant for its botanical value as species rarely cultivated in Banyule's residential gardens, and for its aesthetic contribution to the immediate and local landscape. It is significant at the Local Level.

Details

No Of Trees 1 Estimated Age 40 7 Height(M) Spread(M) 3.45 Circumference(M) Good **Overall Condition** Health Good **Form** Good Good Structure No Public Ownership



No

No

Banyule Code 464

Botanical Name Eucalyptus camaldulensis

Common Name River Red Gum

Location 32 Glenard Drive

Suburb EAGLEMONT

Significance Level	Local	
Landscape	Yes	Historic
Size	Yes	Form
Age	Yes	Remnant

No

Yes Form No
Yes Remnant No
No Habitat No

Aboriginal

Significance Statement

This tree is significant for its outstanding size and age, and for its aesthetic contribution to the immediate and local landscape. It is significant at the Local Level.


Details

Botanical

Horticulture

Significance

No Of Trees Estimated Age 150 18 Height(M) 18 Spread(M) 4.61 Circumference(M) Good **Overall Condition** Health Good **Form** Good Good Structure No Public Ownership



Banyule Code 465

Botanical Name Eucalyptus melliodora

Common Name Yellow Box

Location 131-135 Grimshaw St Suburb GREENSBOROUGH

Significance
Significance Level

Landscape

Size

Age

Local

Yes

Yes

Historic

No

Yes

Form

No No

No

No

Botanical No

Habitat

Remnant

No Aboriginal

Significance Statement

This tree is significant for its outstanding size and age, and for its aesthetic contribution to the immediate and local landscape. It is significant at the Local Level.

Details

Horticulture

No Of Trees

1

Estimated Age

100+ 18

Height(M)
Spread(M)

13

Circumference(M)

3.17

Overall Condition

Public Ownership

Fair

Health

Good

Form

Poor

Structure

Fair No



No

No

No

No

No

Banyule Code 467

Botanical Name Eucalyptus botryoides

Common Name Southern Mahogany

Location 10 Silverdale Rd
Suburb EAGLEMONT

S				

Significance Level Local

Landscape No Historic

Form

Remnant

Habitat

Aboriginal

Size Yes

Age Yes

Botanical No

Horticulture No

Significance Statement

This tree is significant for its outstanding size and age. It is significant at the local level.

Details

No Of Trees 1

Estimated Age 90

Height(M) 22

Spread(M) 20

Circumference(M) 4.24

Overall Condition Fair

Health Good

Form Fair

Structure Fair



No

No

Banyule Code 667

Botanical Name Quercus petraea

Common Name Sessile Oak

Location 2 Beverley Road, Sills Bend

Suburb HEIDELBERG

gn		

Significance Level Local

Landscape Yes Historic Yes

Size Yes Form Yes

Age Yes Remnant

Botanical Yes Habitat No

Horticulture Yes Aboriginal

Significance Statement

Planted in the late 19th Century, these three trees are significant for their outstanding size, age, and form. They are also significant for their horticultural and botanical value as seed stock for future propogation, and their aesthetic contribution to the immediate and local landscape. They are significant at the local level.

Details

No Of Trees 3

Estimated Age ~150

Height(M) 20

Spread(M) 20

Circumference(M) 3.15

Overall Condition EXCELLENT

Health Excellent

Form Excellent

Structure Good

Public Ownership Yes



No

Banyule Code 671

Botanical Name Ulmus procera

Common Name English Elm

Location 268 Grimshaw Street
Suburb WATSONIA NORTH

gn		

Significance Level Local

Landscape No Historic Yes

Size No Form No

Age Yes Remnant No

Botanical No Habitat No

Horticulture No Aboriginal

Significance Statement

This tree is known as the Toll Gate Tree and is significant for its outstanding size, age, and for its historic associations with the Grimshaw Street toll gate. It is significant at the Local Level.

Details

No Of Trees

Estimated Age >100

Height(M) 10

Spread(M) 6

Circumference(M) 1.85

Overall Condition FAIR

Health Fair

Form Poor

Structure Fair



No

Yes

No

No

No

Banyule Code 685

Botanical Name Eucalyptus nicholii

Common Name Narrow-leaved Peppermint

Location Nepean Street Road Reserve

Suburb WATSONIA

0 0	
Significance Level	L

Significance

Local

Landscape	Yes	Historic

Yes Form

Age No Remnant

Habitat

Aboriginal

Botanical No

Horticulture Yes

Significance Statement

This tree is significant for its outstanding size and form, for its horticultural value, and for its aesthetic contribution to the immediate and local landscape. It is significant at the Local Level.

Details

Size

No Of Trees

Estimated Age 60

Height(M) 17

Spread(M) 18

Circumference(M) 2.98

Overall Condition Good

Health Good

Form Good

Structure Good

Public Ownership Yes



Banyule Code 687

Botanical Name Eucalyptus gomphocephala

Common Name Tuart

Location 212 Waterdale Rd

Suburb IVANHOE

Significance
Significance Level

Local

No

Yes

No

Landscape Yes

Historic

No

Size No

Form

No No

No

No

Remnant

Habitat

Aboriginal

Significance Statement

This tree makes an important contribution to the immediate and local landscape and is a species rarely found in this area. It is significant at the Local level.

Details

Botanical

Horticulture

Age

No Of Trees

Estimated Age 60

Height(M) 17

Spread(M) 14

Circumference(M) 2.3

Overall Condition Good

Health Good

Form Fair

Structure Good



No

No

No

No

No

Historic

Form

Remnant

Habitat

Aboriginal

Banyule Code 689

Botanical Name Eucalyptus goniocalyx

Common Name Long-Leafed Box
Location 212 Waterdale Road

Suburb IVANHOE

Sig	nificance	2
٠.		

Significance Level Local

Landscape Yes

Size No

Age No

Botanical No

Horticulture No

Significance Statement

This tree makes an important contribution to the immediate and local landscape. It is significant at the Local

level.

Details

No Of Trees

Estimated Age 80

Height(M) 15

Spread(M) 16

Circumference(M) 3.04

Overall Condition Good

Health Good

Form Fair

Structure Good



No

No

No

Banyule Code 690

Botanical Name Phoenix canariensis

Common Name **Canary Island Date Palm**

Location 128 Ford Street

Suburb **IVANHOE**

Significance

Local Significance Level

Yes Landscape Historic

Yes Size Form No

Yes Remnant Age

Botanical No No Habitat

Horticulture No Aboriginal Significance Statement

This palm is significant for its contribution to the landscape and as a result of its size and age. It is significant

at the Local level.

Details

No Of Trees

Estimated Age 100

14 Height(M)

6 Spread(M)

2.5 Circumference(M)

Fair to Good **Overall Condition**

Fair Health **Form** Good Good Structure No Public Ownership



No

No

No

Banyule Code 691

Botanical Name Ulmus glabra 'Camperdownii'

Common Name Weeping Elm

Location 589 Upper Heidelberg Rd
Suburb HEIDELBERG HEIGHTS

S				

Significance Level Local

Landscape No Historic

Size No Form Yes

Age No Remnant

Botanical No Habitat No

Horticulture No Aboriginal

Details

No Of Trees

Estimated Age 50

Height(M) 7

Spread(M) 7

Circumference(M) 1.2

Overall Condition Good

Health Good

Form Excellent

Structure Good

Public Ownership No

Significance Statement

This tree is significant for its excellent form. It is significant at the Local level.



Banyule Code 693

Botanical Name Eucalyptus polyanthemos

Common Name Red Box

Location 6 St Faiths Rd
Suburb MONTMORENCY

Significance Level	Local		
Landscape	Yes	Historic	No
Size	Yes	Form	No
Age	Yes	Remnant	No
Botanical	No	Habitat	No
Horticulture	No	Aboriginal	No

Significance Statement

This tree is significant as a result for it's outstanding size and age for this species. It also makes an important contribution to the local landscape. It is significant at a Local level.

Details

Structure

Public Ownership

Significance

No Of Trees 1

Estimated Age 120

Height(M) 18

Spread(M) 16

Circumference(M) 3.14

Overall Condition Good

Health Good

Form Good

Fair

No



No

No

Banyule Code 694

Botanical Name Acacia implexa

Common Name Hickory Wattle, Lightwood

Location 590 Upper Heidelberg Rd

Suburb HEIDELBERG

	ıifi		

Significance Level Local

Landscape No Historic No

Size Yes Form No

Age Yes Remnant

Botanical No Habitat No

Horticulture No Aboriginal

Significance Statement

This tree is significant as a result of it's outstanding size and age for this species. It is significant at the Local level.

Details

No Of Trees 1

Estimated Age 60

Height(M) 10

Spread(M) 13

Circumference(M) 2.2

Overall Condition Fair

Health Good

Form Good

Structure Fair



No

Banyule Code 696

Botanical Name Quercus robur

Common Name Common or English Oak

Location 97 Hawdon St
Suburb HEIDELBERG

N10	THI	tır	an	CO
Sig	ny	ic	un	CC

Significance Level Local

Landscape Yes Historic No

Size Yes Form No

Age Yes Remnant

BotanicalNoHabitatNoHorticultureNoAboriginalNo

Significance Statement

This tree is significant for its size and age as well as impact on immediate landscape. It is significant at the Local level.

Details

No Of Trees 1
Estimated Age 110

Height(M) 20

Spread(M) 20

Circumference(M) 3.04

Overall Condition Excellent

Health Excellent

Form Excellent
Structure Excellent



No

Banyule Code 697

Botanical Name Quercus robur

Common Name Common or English Oak

Location 137 Hawdon St
Suburb HEIDELBERG

ign		

Significance Level Local

Landscape Yes Historic No

Size No Form Yes

Age No Remnant No

Botanical No Habitat No

Horticulture No Aboriginal

Significance Statement

This tree is significant for its excellent form and contributes significantly to the immediate and local landscape. It is significant at the Local level.

Details

No Of Trees 1

Estimated Age 110

Height(M) 12

Spread(M) 25

Circumference(M) 3.15

Overall Condition Good

Health Good

Form Excellent

Structure Good



Banyule Code 698

Botanical Name Erythrina lysistemon

Common Name Coral Tree

Location 201 Waterdale Rd

Suburb IVANHOE

S				

Significance Level Local

Historic

No

No

No

Size

Landscape

No No

No

Form

No

Botanical

Horticulture

Age

Yes

No

Habitat

Aboriginal

Remnant

No

Details

No Of Trees

Estimated Age 80

Height(M) 16

roign(ivi)

Spread(M) 10

Circumference(M) 1.8

Overall Condition

Good Good

Health

Form Good

Structure Good

Public Ownership No

Significance Statement

This tree is rarely found growing in this area. It is significant at the Local level.



Banyule Code 699

Botanical Name Ulmus x hollandica

Common Name Dutch Elm

Location 1 Beverley Road
Suburb HEIDELBERG

Significance				
Significance Level	Local			Significance Statement
Landscape	Yes	Historic	No	These trees are significant for their unusual
Size	No	Form	Yes	and excellent form. They serve as local landmarks
Age	No	Remnant	No	and contribute to the immediate and local
Botanical	No	Habitat	No	landscape. They are significant at the Local level.
Horticulture	No	Aboriginal	No	

Details

No Of Trees 2

Estimated Age 80

Height(M) 14

Spread(M) 14

Circumference(M) 1 -1.45

Overall Condition Fair

Health Good

Form Good

Structure Good

Public Ownership Yes



No

No

Banyule Code 700

Botanical Name Brachychiton populneus

Common Name Kurrajong

Location 23 Philip Street
Suburb LOWER PLENTY

Signific	an	ce
----------	----	----

Significance Level Local

Landscape No Historic

Size Yes Form Yes

Age No Remnant No

Botanical Yes Habitat No

Horticulture No Aboriginal

Significance Statement

This tree is rarely found growing in this area. It is also significant as a result of its size and form. It is significant at the Local level.

Details

No Of Trees

Estimated Age Unknown

Height(M) 8

Spread(M) 7

Circumference(M) 2.65

Overall Condition Good

Health Good

Form Good

Structure Poor



No

Banyule Code 701

Botanical Name Eucalyptus leucoxylon

Common Name Yellow Gum

Location 23 Wattle Avenue
Suburb MONTMORENCY

Signific	an	ce
----------	----	----

Significance Level Local

Landscape No Historic No

Size Yes Form No

Age No Remnant Yes

Botanical No Habitat No

Horticulture No Aboriginal

Significance Statement

This remnant tree is significant for its outstanding size. It is significant at the

Local level.

Details

No Of Trees 1

Estimated Age 150

Height(M) 20

Spread(M) 20

Circumference(M) 4.45

Overall Condition Fair

Health Fair

Form Good

Structure Good



No

No

No

Banyule Code 702

Botanical Name Ulmus glabra 'Camperdownii'

Common Name Weeping Elm

Location 354 Upper Heidelberg Road

Suburb IVANHOE

	OF TA	1110	A 14	an
171	YIII	<i>H I I</i> (G)		UР
\sim	gni	,,,,		

Significance Level Local

Landscape No Historic

Size No Form Yes

Age No Remnant

Botanical No Habitat No

Horticulture No Aboriginal

Significance Statement

This tree is significant because of its excellent form. It is significant at the Local level.

Details

No Of Trees

Estimated Age 50

Height(M) 6

Spread(M) 8


Circumference(M) 1.6

Overall Condition Good

Health Good

Form Excellent

Structure Good



Yes

Banyule Code 703

Botanical Name Eucalyptus melliodora

Common Name Yellow Box

Location 229 Rosanna Rd

Suburb ROSANNA

	ıifi		

Significance Level Local

Landscape No Historic No

Size No Form No

Age No Remnant Yes

Botanical No Habitat No

Horticulture No Aboriginal

Significance Statement

This remnant tree is significant for its associations with aborignal culture or heritage. It is significant at the Local level.

Details

No Of Trees

Estimated Age 150

Height(M) 8

Spread(M) 9

Circumference(M) 2.3

Overall Condition Fair

Health Good

Form Fair

Structure Fair



No

No

No

No

No

Banyule Code 708

Botanical Name Eucalyptus mannifera subsp. mannifera

Historic

Form

Remnant

Habitat

Aboriginal

Common Name Brittle Gum

Location 11 Rill Street

Suburb HEIDELBERG

gn		

Significance Level Local

Landscape Yes

Yes

No

NO

Botanical No

Horticulture No

Significance Statement

This tree is significant for its size and for its aesthetic contribution to the immediate and local landscape. It is significant at the Local Level.

Details

Size

Age

No Of Trees

Estimated Age 60-70

Height(M) 16

Spread(M) 25

Circumference(M) 3.6

Overall Condition Fair to Good

Yes

Health Good

Form Fair Structure Fair

Structure Fair



Yes

No

Banyule Code 710

Botanical Name Eucalyptus goniocalyx

Common Name Long-Leafed Box

Location 63 Buena Vista Drive

Suburb MONTMORENCY

	m	711	10	пn	co
9	8	uj	ic	an	ıı

Significance Level Local

Landscape Yes Historic No

Size Yes Form No

Age No Remnant

Botanical No Habitat No

Horticulture No Aboriginal

Significance Statement

This remnant tree is significant beacause of its high landscape contribution and outstanding size. It is significant at the

Local level.

Details

No Of Trees 1

Estimated Age 120

Height(M) 18

Spread(M) 20

Circumference(M) 3.77

Overall Condition Fair

Health Fair

Form Poor

Structure Poor



No

No

No

No

No

Banyule Code 711

Botanical Name Brachychiton acerifolius

Common Name Flame Tree

Location 28 Louise Street
Suburb HEIDELBERG

	OF TA	1110	A 14	an
171	YIII	<i>H I I</i> (G)		UР
\sim	gni	,,,,		

Landscape

Size

Age

Significance Level Local

No Historic

Yes

No

No

No

Remnant

Form

Habitat

Aboriginal Aboriginal

Significance Statement

This tree is significant for its size. It is significant an the Local level.

Details

Botanical

Horticulture

No Of Trees

Estimated Age 60

Height(M) 14

Spread(M) 8

Circumference(M) 2.14

Overall Condition Good

Health Good

Form Fair

Structure Fair



No

No

Banyule Code 713

Botanical Name Eucalyptus melliodora

Common Name Yellow Box

Location 1A Woodland Grove
Suburb MONTMORENCY

S				

Significance Level Local

Landscape Yes Historic No

Size Yes Form No

Age No Remnant

Botanical No Habitat Yes

Horticulture No Aboriginal

Significance Statement

This tree is significant as a result of its size and contribution to the landscape and habitat. It is significant at the Local level.

Details

No Of Trees 1

Estimated Age 100

Height(M) 16

Spread(M) 15

Circumference(M) 2.42

Overall Condition Good

Health Fair

Form Good

Structure Fair



No

Banyule Code 714

Botanical Name Eucalyptus camaldulensis

Common Name River Red Gum

Location 45 Cleveland Avenue

Suburb LOWER PLENTY

	ıifi		

Significance Level Local

Landscape Yes Historic No

Size Yes Form No

Age Yes Remnant Yes

Botanical No Habitat Yes

Horticulture No Aboriginal

Significance Statement

This remnant tree is significant for its outstanding size, age, habitat and contribution to the landscape. It is significant at the Local level.

Details

No Of Trees 1

Estimated Age 200

Height(M) 33

Spread(M) 25

Circumference(M) 6.15

Overall Condition Fair

Health Good

Form Good

Structure Fair



No

Banyule Code 715

Botanical Name Eucalyptus camaldulensis

Common Name River Red Gum

Location 45 Cleveland Avenue

Suburb LOWER PLENTY

	ıifi		

Significance Level Local

Landscape Yes Historic No

Size Yes Form Yes

Age Yes Remnant Yes

Botanical No Habitat Yes

Horticulture Yes Aboriginal

Significance Statement

This remnant tree is significant for its excellent form, outstanding size, age, habitat value and landscape contribution. It also has outstanding horticultural value as seed stock for future propogation. It is significant at the

Local level.

Details

No Of Trees 1

Estimated Age 200

Height(M) 22

Spread(M) 27

Circumference(M) 4.7

Overall Condition Good

Health Good

Form Excellent

Structure Fair



No

No

Banyule Code 721

Botanical Name Araucaria bidwillii

Common Name Bunya-Bunya Pine

Location 16 Brooke St
Suburb EAGLEMONT

	ıifi		

Significance Level Local

Landscape No Historic Yes

Size Yes Form No

Age No Remnant

Botanical No Habitat No

Horticulture No Aboriginal

Significance Statement

This tree is significant because of its historic association with Mount Eagle estate. It is also significant as a result of its size. It is significant at the Local level.

Details

No Of Trees

Estimated Age 150

Height(M) 25

Spread(M) 15

Circumference(M) 3.48

Overall Condition Good

Health Good

Form Good

Structure Good



No

Banyule Code 727

Botanical Name Cupressus torulosa

Common Name **Bhutan Cypress**

41 The Ridgeway, Ivanhoe Grammar School Location

Suburb **IVANHOE**

	ıifi		

Local Significance Level

Yes Landscape No Historic

No Size Form No

No No Remnant Age

Botanical No No Habitat

Horticulture No Aboriginal

Significance Statement

This row of trees is significant for its aesthetic contribution to the immediate and local landscape. It is significant at

the Local Level.

Details

No Of Trees 13 Estimated Age 60

13 - 15 Height(M)

Spread(M)

1.09 - 1.57 Circumference(M)

Good **Overall Condition** Good Health **Form** Good Good Structure

No Public Ownership



No

Banyule Code 731

Botanical Name Quercus robur

Common Name Common or English Oak

10 Salisbury Avenue Location

Suburb **IVANHOE**

S				

Local Significance Level

Yes Landscape No Historic

Yes Size Form No

No No Remnant Age

Botanical No No Habitat

Horticulture No Aboriginal

Significance Statement

This remnant tree is significant for its outstanding size and for its aesthetic contribution to the immediate and local landscape. It is significant at the Local

Level.

Details

No Of Trees

Estimated Age 85

17 Height(M)

20 Spread(M)

3.76 Circumference(M)

Very Good Overall Condition

Good Health

Form Excellent Excellent Structure

No Public Ownership



No

Banyule Code 753

Botanical Name Eucalyptus leucoxylon subsp. connata

Common Name Yellow Gum

Location 4 Greenhill Rd

Suburb GREENSBOROUGH

	ıifi		

Significance Level Local

Landscape Yes Historic No

Size Yes Form No

Age No Remnant No

Botanical No Habitat Yes

Horticulture No Aboriginal

Significance Statement

This tree is significant for its outstanding size and habitat contribution, and for its aesthetic contribution to the immediate and local landscape. It is significant at

the Local Level.

Details

No Of Trees 1

Estimated Age 100

Height(M) 18

Spread(M) 20

Circumference(M) 2.98

Overall Condition Good

Health Good

Form Good

Structure Good



No

No

No

No

No

Banyule Code 754

Botanical Name Quercus suber

Common Name Cork Oak

1/12 Finlayson St Location

Suburb **ROSANNA**

Sig	nifica	nce

Significance Level

Yes Landscape

Yes

Yes

Yes

Horticulture No

Local

Historic

Form

Remnant Habitat

Aboriginal

Significance Statement

This tree is significant for its size and also for its botanical value as species rarely cultivated in Banyule's residential gardens. It is significant at the Local

Level.

Details

Botanical

Size

Age

No Of Trees

Estimated Age 95

11 Height(M)

14 Spread(M)

2.76 Circumference(M)

Good **Overall Condition**

Good Health

Form Good

Good Structure

No Public Ownership



No

Banyule Code 755

Botanical Name Eucalyptus melliodora

Common Name Yellow Box

Location 31 Byron Avenue
Suburb LOWER PLENTY

Significance

Significance Level Local

Landscape Yes Historic No

Size Yes Form No

Age Yes Remnant Yes

Botanical No Habitat No

Horticulture No Aboriginal

Significance Statement

This remnant tree is significant for its outstanding size and age, and for its aesthetic contribution to the immediate and local landscape. It is significant at

the Local Level.

Details

No Of Trees 1

Estimated Age 150

Height(M) 17

Spread(M) 23

Circumference(M) 3.45

Overall Condition Good

Health Good

Form Good

Structure Good



No

Banyule Code 766

Botanical Name Eucalyptus melliodora

Common Name Yellow Box

Location Rattray Road, Road Reserve and Right of Way RW355

Suburb MONTMORENCY

	ıifi		

Significance Level Local

Landscape Yes Historic No

Size Yes Form No

Age Yes Remnant No

Botanical No Habitat No

Horticulture No Aboriginal

Significance Statement

This avenue of mature indigenous trees is significant for its outstanding aesthetic contribution to the immediate and local landscape. This avenue of trees is significant at the Local Level.

Details

No Of Trees

Estimated Age Oldest 120

Height(M) 24

Spread(M) 18

Circumference(M) 4.61

Overall Condition Good

Health Good

Form Good

Structure Good



No

No

Banyule Code 770

Botanical Name Eucalyptus rubida

Common Name Candle Bark Gum

Location 25 Belmont Crescent

Suburb MONTMORENCY

Significance

Significance Level Local

Landscape No Historic No

Size No Form No

Age No Remnant

Botanical Yes Habitat Yes

Horticulture No Aboriginal

Significance Statement

This stand of indigenous trees are significant for their botanical value and habitat value. They are significant at the

Local Level.

Details

No Of Trees 8

Estimated Age 60-80

Height(M) 18

Spread(M) 20

Circumference(M) 2.04

Overall Condition FAIR TO GOOD

Health Good

Form Good

Structure Good



No

Banyule Code 771

Botanical Name Eucalyptus melliodora

Common Name Yellow Box

Location 25 Belmont Crescent
Suburb MONTMORENCY

Significance

Significance Level Local

Landscape No Historic No

Size No Form No

Age No Remnant No

Botanical No Habitat Yes

Horticulture No Aboriginal

Significance Statement

This indigenous tree is significant for its habitat value. It is significant at the

Local Level.

Details

No Of Trees 1

Estimated Age ~100

Height(M) 17

Spread(M) 10

Circumference(M) 3.08

Overall Condition Poor to Fair

Health Fair

Form Fair
Structure Poor



Banyule Code 773

Botanical Name Eucalyptus melliodora

Common Name **Yellow Box**

36 Were Street Location Suburb **MONTMORENCY**

Significance Level	

Significance

Local

Yes

Yes

No

Yes Landscape

Historic

Remnant

Form

No

No

No

No

No

Horticulture No Habitat Aboriginal

Significance Statement

This tree is significant for its outstanding size and age, and for its aesthetic contribution to the immediate and local landscape. It is significant at the Local Level.

Details

Botanical

Size

Age

No Of Trees

Estimated Age

Overall Condition

100

23 Height(M)

16 Spread(M)

2.86 Circumference(M)


Good

Good Health

Form Good

Good Structure

Yes Public Ownership



No

No

Banyule Code 775

Botanical Name Eucalyptus goniocalyx

Common Name Long-Leafed Box

Location Were Street Road Reserve

Suburb MONTMORENCY

Significance	ıfıcance
--------------	----------

Significance Level Local

Landscape Yes Historic No

Size Yes Form No

Age Yes Remnant

Botanical No Habitat No

Horticulture No Aboriginal

Significance Statement

This tree is significant for its outstanding size and age, and for it's aesthetic contribution to the immediate and local landscape. It is significant at the local level.

Details

No Of Trees 1

Estimated Age 90

Height(M) 16

Spread(M) 15


Circumference(M) 2.64

Overall Condition Good

Health Good

Form Good

Structure Good



No

No

No

Banyule Code 776

Botanical Name Eucalyptus melliodora

Common Name Yellow Box

Location 2B Wellington Street
Suburb MONTMORENCY

8 3	
Significance Level	ı

Significance

Local

Landscape Yes

No Form

Historic

Age No Remnant

Botanical No Habitat No Horticulture No Aboriginal No

Significance Statement

This tree is significant for its aesthetic contribution to the immediate and local landscape. It is significant at the Local Level.

Details

Size

No Of Trees 1

Estimated Age 100

Height(M) 19

Spread(M) 18

Circumference(M) 3.17

Overall Condition Good

Health Good

Form Good

Structure Good



No

Yes

No

Yes

No

Banyule Code 778

Botanical Name Eucalyptus viminalis

Common Name Manna Gum

Kenilworth Parade Road Reserve Location

Suburb **IVANHOE**

3.3	
Significance Level	Loca

Significance

No

No

Landscape	163	
Size	Yes	

Form

Historic

Remnant Habitat

No Aboriginal

Significance Statement

This tree is significant for its outstanding size, form, habitat value, and for its aesthetic contribution to the immediate and local landscape. It is significant at the Local Level.

Details

Height(M)

Botanical

Horticulture

Age

No Of Trees Estimated Age ~70

19

15 Spread(M) 3.3 Circumference(M)

Overall Condition Good

Health Good

Form Good Structure Good



No

No

No

Banyule Code 782

Botanical Name Eucalyptus camaldulensis

Common Name **River Red Gum**

Rattray Road, Road Reserve Location

Suburb **MONTMORENCY**

	ıifi		

Local Significance Level

Yes Landscape Historic

No Size Form No

No Remnant Age

Botanical Yes Yes Habitat

Horticulture No Aboriginal

Significance Statement

This indigenous tree is significant for its botanical value and habitat value, and for its outstanding aesthetic contribution to the immediate and local landscape. It is significant at the Local Level.

Details

No Of Trees

90-100 Estimated Age

25 Height(M)

18 Spread(M)

2.45 Circumference(M)

Good **Overall Condition**

Good Health

Good **Form**

Good Structure

Yes



Banyule Code 784

Botanical Name Eucalyptus melliodora

Common Name Yellow Box

Location McFarlane Street Road Reserve

Suburb MONTMORENCY

2	l	g	n	U	tı	c	a	n	с	е
	-	•		•						

Landscape

Size

Age

Significance Level Local

Yes Form

Yes

No

. . .

No

No

Remnant

Historic

Habitat

Aboriginal

No

No

No

No

No

Significance Statement

This indigenous tree is significant for outstanding size and age. It is significant at the Local Level.

Details

Botanical

Horticulture

No Of Trees

Estimated Age 100+

Height(M) 20

Spread(M) 18

Circumference(M) 4.05

Overall Condition Good

Health Good

Form Good

Structure Good



No

Banyule Code 786

Botanical Name Eucalyptus melliodora

Common Name Yellow Box

Location 13 Wilson Avenue
Suburb MONTMORENCY

Signific	an	ce
----------	----	----

Significance Level Local

Landscape Yes Historic No

Size Yes Form Yes

Age No Remnant No

Botanical No Habitat No

Horticulture No Aboriginal

Significance Statement

This tree is significant for its outstanding size and form, and for its aesthetic contribution to the immediate and local landscape. It is significant at the Local Level.

Details

No Of Trees 1

Estimated Age >100

Height(M) 21

Spread(M) 23


Circumference(M) 2.83

Overall Condition Very Good

Health Good

Form Good

Structure Good



Banyule Code 788

Botanical Name E.Melliodora, E. Goniocalyx, E.Rubida, Bursaria

Common Name Vegetation Community

Location Sackville Street Road Reserve

Suburb MONTMORENCY

Significance

Significance Level Local

Landscape No Historic No

Size No Form No

Age No Remnant No

Botanical No Habitat Yes

Horticulture No Aboriginal No

Significance Statement

This stand of mixed indigenous tree species are significant for their habitat value. They are significant at the local

level.

Details

No Of Trees 16

Estimated Age Various

Height(M) Various

Spread(M) Various


Circumference(M) Various

Overall Condition Various

Health

Form

Structure



No

Banyule Code 789

Botanical Name Eucalyptus sideroxylon

Common Name Red Iron Bark

Location Were Street Road Reserve

Suburb MONTMORENCY

	m	711	10	пn	co
9	8	uj	ic	an	ıı

Significance Level Local

Landscape Yes Historic No

Size Yes Form Yes

Age No Remnant No

Botanical No Habitat No

Horticulture No Aboriginal

Significance Statement

This tree is significant for its outstanding size and form, and for its aesthetic contribution to the immediate and local landscape. It is significant at the Local

Level.

Details

No Of Trees 1

Estimated Age 65

Height(M) 15

Spread(M) 18

Circumference(M) 2.92

Overall Condition Good

Health Good

Form Good

Structure Good



No

No

Banyule Code 799

Botanical Name Cupressus torulosa

Common Name Bhutan Cypress
Location 5 Brooke Street
Suburb EAGLEMONT

Significance

Significance Level Local

Landscape Yes Historic No

Size No Form No

Age No Remnant

Botanical No Habitat No

Horticulture No Aboriginal

Significance Statement

This stand of trees are significant for their outstanding aesthetic contribution to the immediate and local landscape. They are significant at the Local Level.

Details

No Of Trees 10

Estimated Age ~80

Height(M) 16-17

Spread(M) 4-5

Circumference(M) 2.20

Overall Condition Good

Health Good

Form Good

Structure Good



No

Banyule Code 800

Botanical Name Eucalyptus camaldulensis

Common Name River Red Gum

Location 153 Lower Plenty Road, Rosanna Parklands

Suburb ROSANNA

Significance

Significance Level Local

Landscape No Historic No

Size No Form No

Age Yes Remnant Yes

Botanical No Habitat Yes

Horticulture No Aboriginal

Significance Statement

This remnant tree provides significant habitat for native fauna, it is also of outstanding size. It is significant at the

Local level.

Details

No Of Trees 1

Estimated Age 250+

Height(M) 20

Spread(M) 24

Circumference(M) 4.46

Overall Condition Good

Health Good

Form Good

Structure Fair



Yes

No

Banyule Code 803

Botanical Name Eucalyptus sideroxylon

Common Name Red Iron Bark

Location Were Street Road Reserve

Suburb MONTMORENCY

ign		

Significance Level Local

Landscape Yes Historic No

Size No Form Yes

Age No Remnant No

Botanical No Habitat

Horticulture No Aboriginal

Significance Statement

This tree is significant for its outstanding form and habitat value, and for its aesthetic contribution to the immediate and local landscape. It is significant at

the Local Level.

Details

No Of Trees 1

Estimated Age ~80

Height(M) 16

Spread(M) 18

Circumference(M) 2.98

Overall Condition Good

Health Good

Form Good

Structure Good



No

No

Banyule Code 807

Botanical Name Corymbia citriodora

Common Name Lemon Scented

Location 11-15 Lochabar Court

Suburb IVANHOE

S				

Significance Level Local

Landscape Yes Historic No

Size No Form No

Age No Remnant

Botanical No Habitat No

Horticulture No Aboriginal

No

Significance Statement

This pair of trees are significant for their outstanding aesthetic contribution to the immediate and local landscape. They are significant at the Local Level.

Details

No Of Trees 2
Estimated Age 55
Height(M) 18

Spread(M) 15

Circumference(M) 2.11

Overall Condition Good

Health Good
Form Good

Structure Good

Structure Good



Banyule Code 812

Botanical Name Eucalyptus x Studleyensis

Common Name Studley Park Gum

Location 208 Mountain View Road

Suburb BRIAR HILL

Significance
Significance Level

State

Landscape Yes

Historic

No

Size Yes

Form

Yes

Yes

Yes

No

Age Yes

Remnant

Yes

No

Habitat

Aboriginal

Significance Statement

This remnant tree is significant for its outstanding size and form, its habitat value, and its botanical value due to the species' rarity. It is also significant for its aesthetic contribution the immediate and local landscape. It is significant at the

State Level.

Details

Botanical

Horticulture

No Of Trees

Estimated Age 150+

Height(M) 28

Spread(M) 26

Circumference(M) 4.4

Overall Condition Very Good

Health Good

Form Good

Structure Good



Banyule Code 830

Botanical Name Eucalyptus gomphocephala

Common Name Tuart

Location 11-15 Lochabar Court

Suburb IVANHOE

Significance Level	Local		
Landscape	Yes	Historic	No
Size	Yes	Form	No
Age	No	Remnant	No
Botanical	Yes	Habitat	No
Horticulture	No	Aboriginal	No


Significance Statement

This tree is significant for its outstanding size, its botanical value as a rarely planted native species in Melbourne, and for its aesthetic contribution to the immediate and local landscape. It is significant at the Local Level.

Details

Significance

No Of Trees Estimated Age 55 20 Height(M) 14 Spread(M) 2.93 Circumference(M) Good **Overall Condition** Health Good Form Good Good Structure No Public Ownership



Yes

No

Banyule Code 832

Botanical Name Eucalyptus camaldulensis

Common Name River Red Gum

Location 290 - 332 Banyule Road - Main Yarra Trail

Suburb VIEWBANK

Significance	ıfıcance
--------------	----------

Significance Level Local

Landscape Yes Historic No

Size Yes Form Yes

Age Yes Remnant

Botanical Yes Habitat Yes

Horticulture No Aboriginal

Good

Significance Statement

This remnant tree is significant for its outstanding form, size, and age. It is also significant for its habitat and botanical value, and for its aesthetic contribution to the immediate and local landscape. It is significant at the local level.

Details

Structure

No Of Trees 1

Estimated Age ~300

Height(M) 15

Spread(M) 21

Circumference(M) 5.23

Overall Condition EXCELLENT

Health Good

Form Excellent



No

Banyule Code 841

Botanical Name Eucalyptus camaldulensis

Common Name River Red Gum

Location Rattray Road, Road Reserve

Suburb MONTMORENCY

	ıifi		

Significance Level Local

Landscape Yes Historic No

Size No Form No

Age No Remnant No

Botanical Yes Habitat Yes

Horticulture No Aboriginal

Significance Statement

This mature indigenous tree is significant for its botanical value and for its outstanding aesthetic contribution to the immediate and local landscape. It is significant at the Local level.

Details

No Of Trees

Estimated Age 80-90

Height(M) 20

Spread(M) 17

Circumference(M) 2.33

Overall Condition FAIR TO GOOD

Health Good

Form Fair Structure Fair



No

No

Banyule Code 842

Botanical Name Eucalyptus melliodora

Common Name Yellow Box

Location 7 Wellington Street
Suburb MONTMORENCY

Significance Level Local

Landscape Yes Historic No

Size No Form No

Age No Remnant

Botanical No Habitat No

Horticulture No Aboriginal

Significance Statement

This tree is significant for its aesthetic contribution to the immediate and local landscape. It is significant at the Local Level.

Details

No Of Trees 1

Estimated Age 100

Height(M) 21

Spread(M) 14

Circumference(M) 2.83

Overall Condition FAIR TO GOOD

No

Health Good
Form Fair
Structure Good



No

No

Banyule Code 843

Botanical Name Schinus molle var. areira

Common Name Peppercorn Tree

Location 11-15 Lochabar Court

Suburb IVANHOE

Significance

Significance Level Local

Landscape No Historic No

Size Yes Form Yes

Age Yes Remnant

Botanical No Habitat No

Horticulture No Aboriginal

Significance Statement

This tree is significant for its outstanding size, age, and form. It is significant at

the Local Level.

Details

No Of Trees 1

Estimated Age 80+

Height(M) 12

Spread(M) 15

Circumference(M) 4.12

Overall Condition Excellent

Health Good

Form Good

Structure Good



No

Banyule Code 844

Botanical Name Corymbia citriodora

Common Name Lemon Scented

Location 22 Lower Heidelberg Road

Suburb IVANHOE

	ıifi		

Significance Level Local

Landscape No Historic No

Size Yes Form Yes

Age Yes Remnant No

Botanical No Habitat No

Horticulture No Aboriginal

Significance Statement

This tree is significant for its outstanding size, age and, form, and for its aesthetic contribution to the immediate and local landscape. It is significant at the Local Level.

Details

No Of Trees 1

Estimated Age 100

Height(M) 16

Spread(M) 25

Circumference(M) 3.1

Overall Condition Good

Health Good

Form Good

Structure Good



No

No

Banyule Code 847

Botanical Name Quercus robur

Common Name
Common or English Oak
Location
2 Beverly Road, Sills Bend

Suburb HEIDELBERG

S					

Significance Level Local

Landscape Yes Historic Yes

Size Yes Form Yes

Age Yes Remnant

Botanical Yes Habitat No

Horticulture Yes Aboriginal

Significance Statement

Planted in the late 19th Century, this tree is significant for its outstanding size, age and form. It is significant at the local level

Details

No Of Trees 1

Estimated Age ~150

Height(M) 17

Spread(M) 21


Circumference(M) 2.83

Overall Condition EXCELLENT

Health Good

Form Excellent

Structure Good
Public Ownership Yes



No

Banyule Code 854

Botanical Name Eucalyptus camaldulensis

Common Name River Red Gum

Location Rattray Road, Road Reserve

Suburb MONTMORENCY

	ıifi		

Significance Level Local

Landscape Yes Historic No

Size Yes Form Yes

Age No Remnant No

Botanical Yes Habitat Yes

Horticulture No Aboriginal

Significance Statement

This mature indigenous tree is significant its outstanding size and form, botanical value and habitat value, and for its outstanding aesthetic contribution to the immediate and local landscape. It is significant at the Local level.

Details

No Of Trees 1

Estimated Age 90-100

Height(M) 23

Spread(M) 20

Circumference(M) 2.42

Overall Condition Good

Health Good

Form Good

Structure Good



No

Banyule Code 855

Botanical Name Quercus coccinea

Common Name Scarlet Oak

Location 83 Locksley Road

Suburb IVANHOE

Significance Level Local

Landscape Yes Historic No

Size No Form No

Age No Remnant No

Botanical No Habitat No

Horticulture Yes Aboriginal

Significance Statement

This tree is significant for its horticultural value as species rarely cultivated in Banyule's residential gardens, and for its aesthetic contribution to the immediate and local landscape. It is significant at

the Local Level.

Details

No Of Trees 1

Estimated Age ~70

Height(M) 11

Spread(M) 12

Circumference(M) 2.20

Overall Condition Good

Health Good

Form Good

Structure Good



Yes

No

Banyule Code 859

Botanical Name Eucalyptus camaldulensis

Common Name River Red Gum

Location 136 Banyule Road, Banyule Flats

Suburb HEIDELBERG

	OF M	***	10	A 14	an
171	YII		u:	an	UP.
\sim	~ .	•	•••		

Significance Level Local

Landscape No Historic No

Size Yes Form Yes

Age Yes Remnant Yes

Habitat

Horticulture No Aboriginal

No

Significance Statement

This remnant tree is significant for its outstanding size, age, form, and habitat value. It is significant at the Local Level.

Details

Botanical

No Of Trees 1

Estimated Age 300+

Height(M) 23

Spread(M) 21

Circumference(M) 4.93

Overall Condition Good

Health Good

Form Good

Structure Good



Banyule Code 860

Botanical Name Eucalyptus x Studleyensis

Common Name Studley Park Gum

Location 136 Banyule Road - Banyule Flats

Suburb HEIDELBERG

Significance Significance Level	State		
Landscape	Yes	Historic	No
Size	Yes	Form	Yes
Age	Yes	Remnant	Yes
Botanical	Yes	Habitat	Yes
Horticulture	No	Aboriginal	No

Significance Statement

This remnant tree is significant for its outstanding size, age, form, its habitat value, and its botanical value due to the species' rarity. It is also significant for its aesthetic contribution the immediate and local landscape. It is significant at the State Level.

Details No Of Trees Estimated Age 200+ 24 Height(M) 26 Spread(M) 4.33 Circumference(M) Good **Overall Condition** Good Health **Form** Good Good Structure Yes Public Ownership



No

No

Banyule Code 861

Botanical Name Eucalyptus camaldulensis

Common Name River Red Gum

Location 136 Banyule Road - Banyule Flats

Suburb HEIDELBERG

	ıifi		

Significance Level Local

Landscape No Historic Yes

Size No Form No

Age No Remnant

Botanical No Habitat Yes

Horticulture No Aboriginal

Significance Statement

This stand of trees are significant for their habitat value and for their historic associations with Banyule Homestead. They are significant at the Local Level.

Details

No Of Trees 5

Estimated Age 100+

Height(M) 15

Spread(M) 9

Circumference(M) 2.20~

Overall Condition Poor

Health Poor

Form Fair

Structure Fair

